

A zoning change is requested for the property shown on the attached map. You are listed as an organization within a ½ mile of the proposed change. The purpose of this notice is to provide you with an opportunity for public comment. You may:

- 1. Attend the public hearing to present your views and opinions or just merely to observe the proceedings; or
- 2. Provide a written statement to the Chair of the Commission expressing your support, concerns, or opposition to this case; or
- 3. Take no further action

Approval or denial of the proposed zoning change by the Zoning Commission is only a recommendation to the City Council. City Council makes the final determination on the outcome of a zoning change.

If you want to comment on this case, please return the form below with any additional written commentary. Letters can be submitted via mail or email as described below. Please submit your response by the Monday before the hearing by 5:00 pm. All letters should reference the relevant case number.

Email: zoninglanduse@fortworthtexas.gov

Mail: Chair of the Zoning Commission

c/o Development Services, City Hall 200 Texas St, Fort Worth, TX 76102

To register to speak at the Zoning Commission hearing, please visit fortworthtexas.gov/calendar and select the Zoning Commission meeting date. The deadline for speaker registration is 5:00 p.m. the day before the hearing.

To register to speak at the City Council hearing, please visit fortworthtexas.gov or contact the City Secretary's Office at 817-392-6150.

Case Number:				
Applicant:	Site Address:		Council District:	
Current Zoning:	Proposed Zoning:		Proposed Use:	

Please complete the section below for your organization, or send a separate letter to the email or mailing address listed above.

Organization Name:	Oppose Support	
Signature of Representative:	Printed Name of Representative:	

PUBLIC HEARING DATES		
Zoning Commission		
City Council		
Location: Council Chambers, Second Floor of City Hall		
LOCATION MAP		

EXAMPLE 7 ZONING CHANGE / SITE PLAN A	PPLICATION
CONTACT INFORMATION	
PROPERTY OWNER KELLER ESTATES LLC (Vijayabalan Babu)	
Mailing Address City, State, Zip	FORT WORTH, TEXAS 76137
Phone 8178213650 Email VBABU4620@GMAIL.COM	
APPLICANTELIZABETH ALVAREZ VILLAIZAN - ROBERTO NUNEZ (ALCHEMI DP)	
Mailing Address <u>4740 W MOCKINGBIRD</u> City, State, Zip	DALLAS, TEXAS
Phone 806-570-4867 Email ALCHEMIDP@OUTLOOK.COM	
AGENT / OTHER CONTACT	
Mailing Address City, State, Zip	
Phone Email	
Note: If the property owner is a corporation, partnership, trust, etc., documentation must person signing the application is legally authorized to sign on behalf of the organization. PROPERTY DESCRIPTION	, ,
Site Location (Address or Block Range): <u>5350 BASSWOOD - LOT 50, BLOCK 53</u>	
Total Rezoning Acreage: 2.96 🛛 I certify that an exhibit map showing the ent	ire area to be rezoned is attached.
If multiple tracts are being rezoned, the exhibit map must clearly label each tract and the current of description or certified metes and bounds description is required for each tract, as described below	
Is the property platted?	
YES - PLATTED Subdivision, Block, and Lot (list all):	
Is rezoning proposed for the entire platted area? 🖄 Yes 🛛 No 👘 Total Platted Area	a:acres
Any partial or non-platted tract will require a certified metes and bounds description	as described below.
NO – NOT PLATTED A Registered Texas Surveyor's certified metes and bounds legal description is require the surveyor's name, seal, and date. The metes and bounds must begin at a corner p metes and bounds descriptions must close. If the area to be rezoned is entirely enco the deed description is acceptable. The certified metes and bounds description must	platted lot or intersect with a street. All mpassed by a recorded deed, a copy of

Total Area Described by Metes and Bounds: ______acres

APPLICATION TYPE

Please check the box next to the description that applies to your project. Make sure to select the corresponding application type when submitting your application in Accela (Zoning Change or Site Plan Amendment).

Zoning Change Application	Site Plan Amendment	
□ Rezoning from one standard zoning district to another	□ Submitting a required site plan for an existing PD	
IX Rezoning to Planned Development (PD) District	(no change to development standards or waivers)	
□ Adding a Conditional Use Permit (CUP) Overlay	□ Amending a previously approved PD or CUP site plan	
Modifying development standards, waivers, and/or land uses for an existing PD or CUP	Existing PD or CUP Number: Previous Zoning Case Number:	

DEVELOPMENT INFORMATION

Current Zoning District(s):	Cf	_ Proposed Zoning District(s): _	PLANNED DEVELOPMENT
Current Use of Property:	SINGLE BUILDING ON SITE CURRENT USE IS COMMUNITY HOME		
Proposed Use of Property:	WE WOULD LIKE TO BRING IN ALL LAND USES FROM THE "E"		
······································	NEIGHBOORHOOD ZONING DISTRICTS		
	For Planned Develop	ment (PD) Requests Only	

First, reference Ordinance Section 4.300 to ensure your project qualifies for PD zoning. If so, complete the following: Base

Zoning District Proposed for PD: PLANNED DEVELOPMENT TO ADD LAND USES FROM "E" NEIGHTBORHOOD ZONING DISTRICT PLANNED DEVELOPMENT ADDING LAND USES FROM "E" NEIGHTBORHOOD ZONING DISTRICT, KEEPING ALL EXISTING LAND USES

Are Development Standards or Waivers being requested?
Yes
No If yes, please list below:

Site Plan Included (completed site plan is attached to this application)

Site Plan Required (site plan will be submitted at a future time for approval by Zoning Commission and City Council)

Site Plan Waiver Requested (in the box above, explain why a waiver is needed)

For Conditional Use Permit (CUP) Requests Only

Current Zoning of Property:

Additional Use Proposed with CUP:

Are Development Standards or Waivers being requested?
Yes
No If yes, please list below:

A site plan meeting requirements of the attached checklist is included with this application (required for all CUP requests)

DETAILED PROJECT DESCRIPTION

Please provide a detailed summary of your proposal below. This should include a detailed description of the proposed use and reason for rezoning, how this use is compatible with surrounding land uses and the City's Comprehensive Plan, and any other details relevant to your request. Feel free to attach additional pages, concept plans, etc. as needed.

For PD or CUP requests, please explain why your proposal cannot be accommodated by standard zoning districts, clarify if any waivers are being requested and why, and detail any changes from previously approved site plans or development standards.

Our request for a Change in zoning to a planned development in order to keep the current Cf zoning district to allow for the existing land uses to continue to operate. We would also like to add the following land uses.

- Convenient Store
- Restaurant
- Office
- Retail
- Personal Service uses such as barber shop or beauty salon

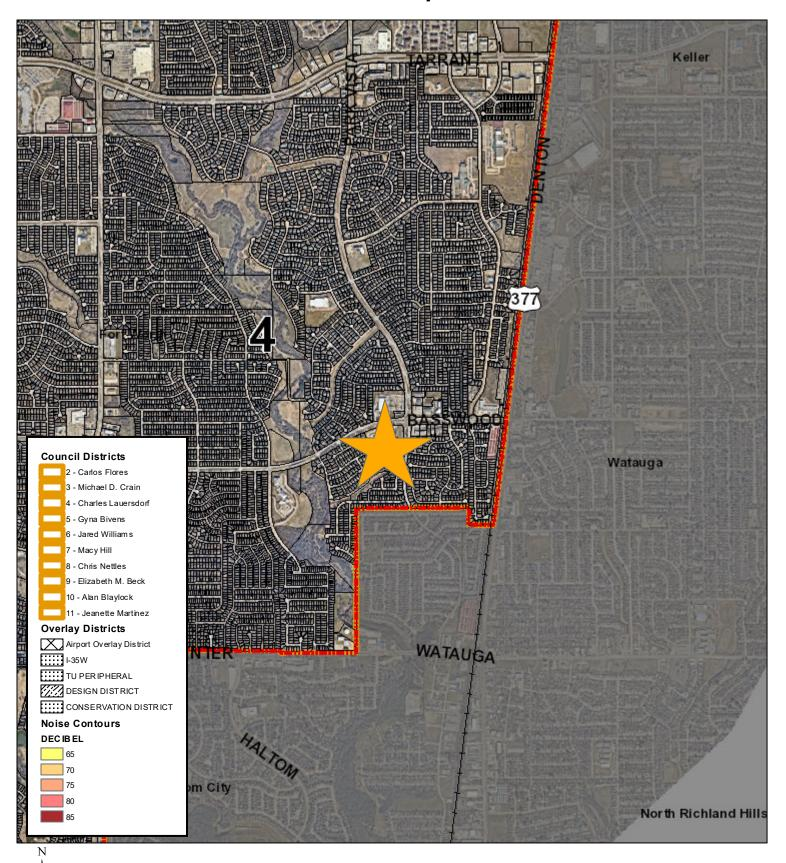
The current district does not allow the land uses above, so we would like to incorporate these land uses as well lot, setback, and other requirements to meet code, and accomodate the development. Part of our proposal includes improvements to the site, and new structures, parking, and landscape. 10,000 Square feet of retail, restaurant, Convenient Store. 5,000 Square feet of Office and retail.



Aerial Photo Map

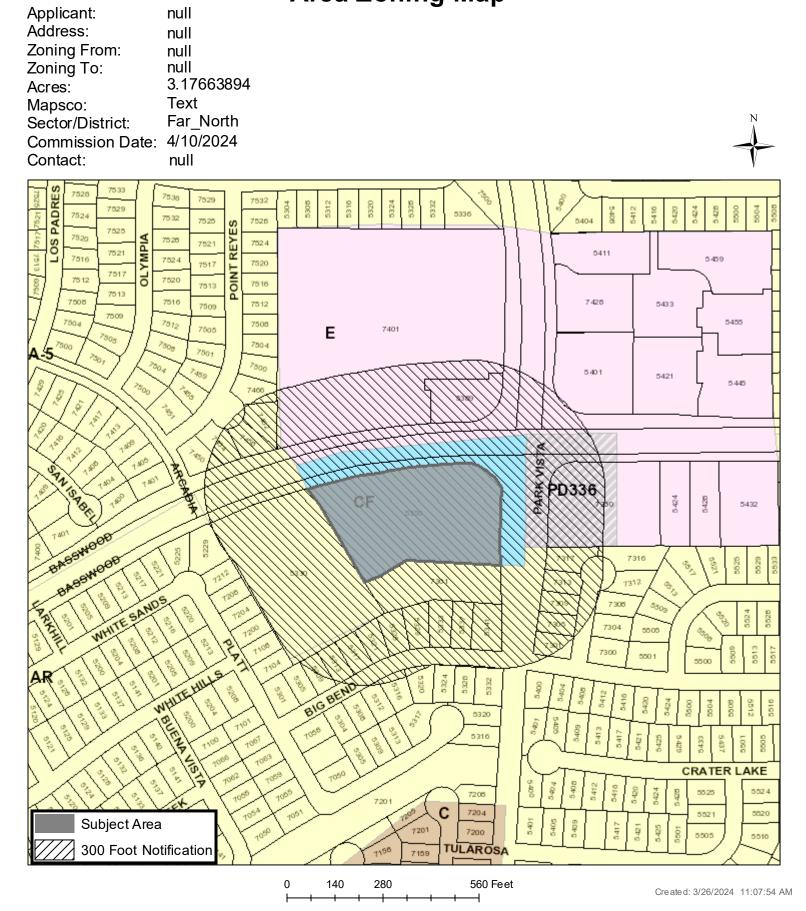






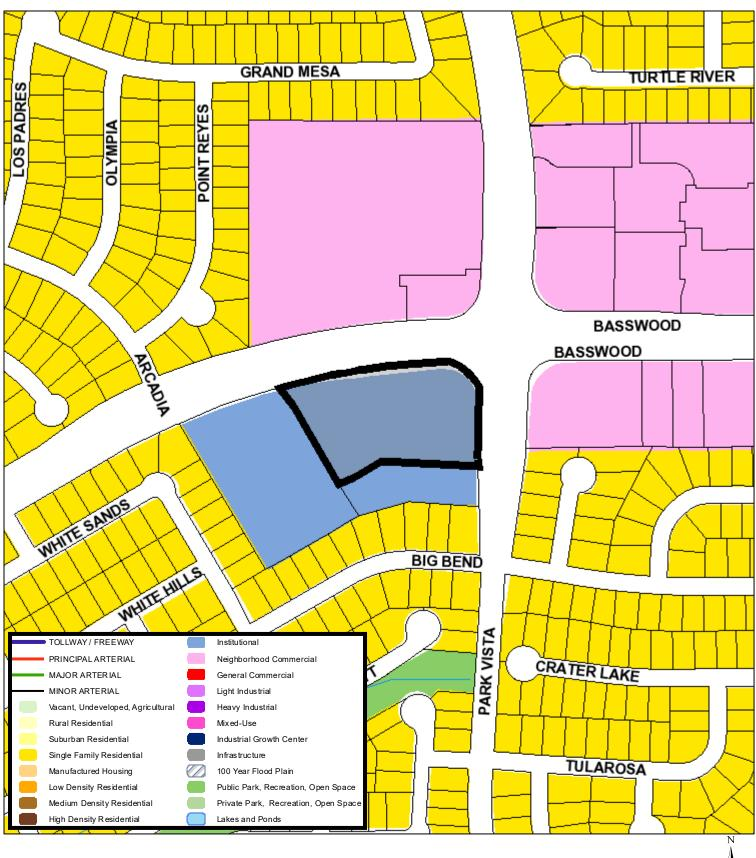
0







Future Land Use

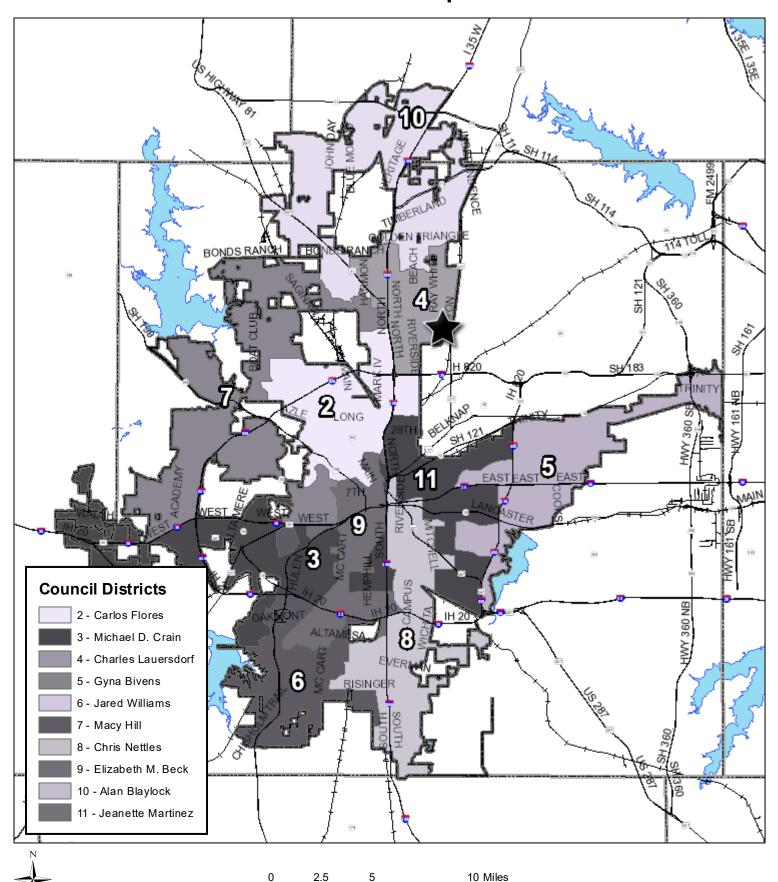


A Comprehensive Plan shall not constitute zoning regulations or establish zoning district boundaries. (Texas Local Government Code, Section 213.005.) Land use designations were approved by City Council on March 6, 2018.

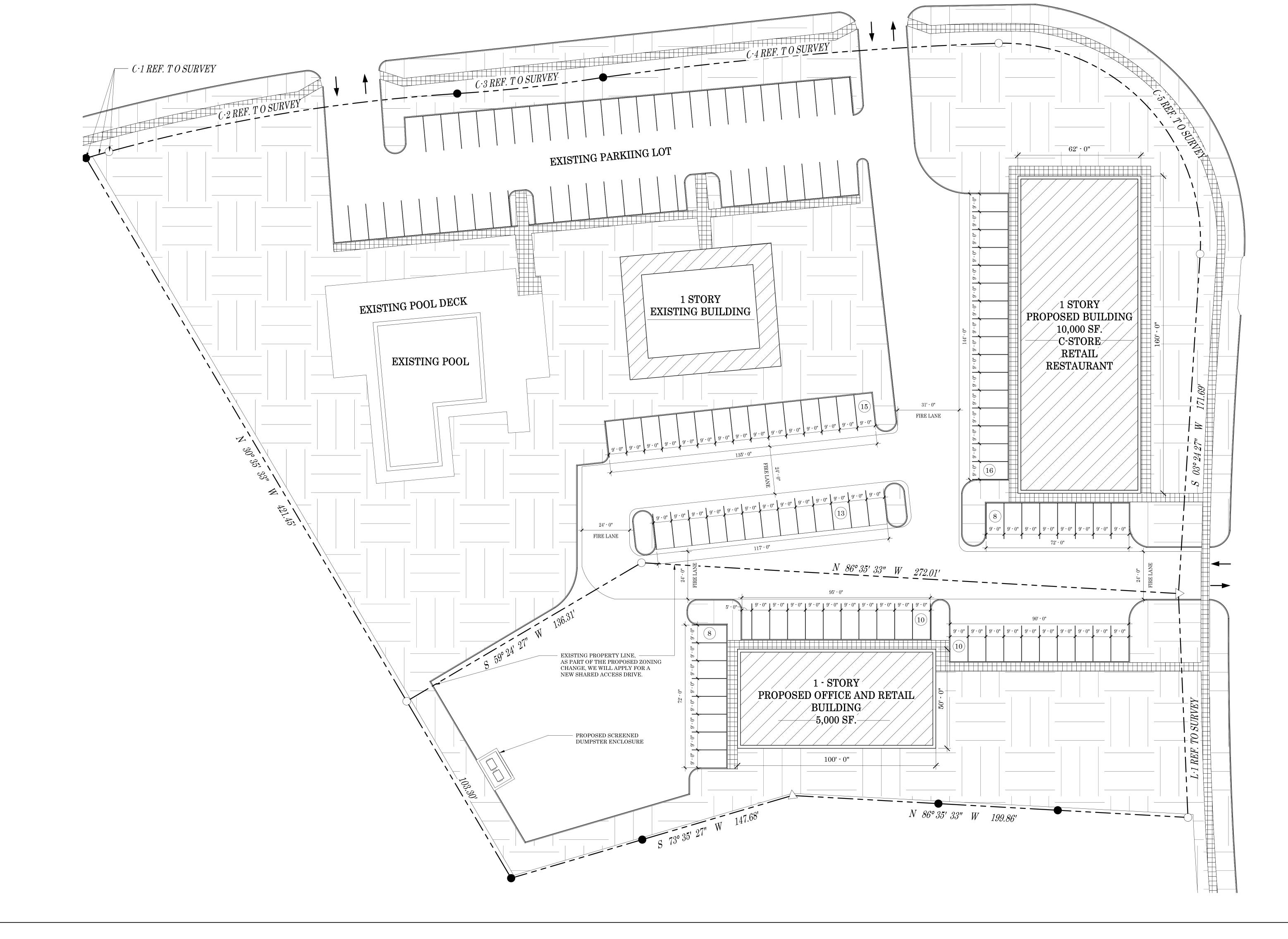
FORT WORTH®

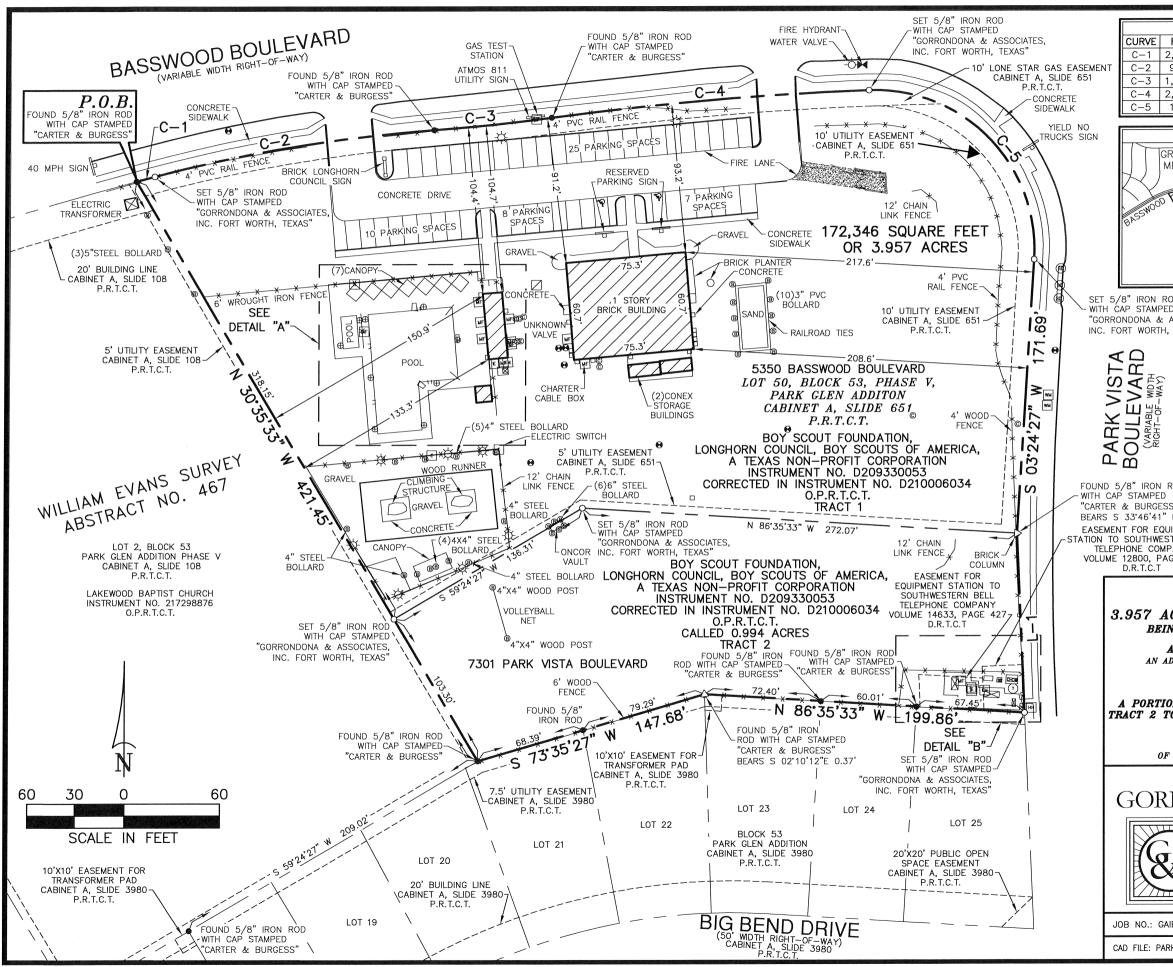
ZC-24-022

Location Map



2.5 5





MESA Image: Solution of a calculated point ROD Calculated point CE Calculated point							
RADIUS DELTA CHORD BEARING CHORD LENOTH ARC LENGTH 2,080.00 00 19'27'' N 80'35'49'' E 11.77' 11.77' 980.00' 10'22'12'' N 80'35'49'' E 177.13' 177.37' 1,200.00' 10'32'16'' N 80'35'40'' E 173.50'' 73.51'' 1,200.00' 95'33'54'' S 44'22'27'' E 148.12'' 166.79'' VICINITY MAP US 100.00' 95'33'54'' S 44'22'27'' E 148.12'' 166.79'' VICINITY MAP US 10.00' 95'33'54'' S 44'22'27'' E 148.12'' 166.79'' VICINITY MAP US 10.00'' 95'33'54'' S 44'22'27'' E 148.12'' 166.79'' VICINITY MAP US 10.00'' 95'33'54'' S 44'22'27'' E 148.12'' 166.79'' VICINATAGE SOUTHANDE US US US 10''''''''''''''''''''''''''''''''''''		CURVE T	ABLE				
2,080.00 ⁻ 00'19'27 N 75'14'59" E 11,77' 11,77' 980.00 ⁻ 10'22'12" N 86'03'29" E 177,13' 177,13' 1,220.00 ⁻ 03'27'08" N 84'03'20" E 73,51' 1,220.00 ⁻ 03'27'08" N 84'03'20" E 73,51' 2,068.00 ⁻ 05'30'51" N 85'05'05" E 198.95' 199.03' 100.00 ⁻ 95'33'54" S 44'22'27" E 148.12' 166.79' INT MAP UNINE TABLE INT CINITY MAP UNINE TABLE	RADIUS DE		T	RD LENGTH	ARC LENGTH		
BBD.00 10/22/12" N B0/35/49" E 177.13' 177.37' 1,220.00 05/327/06" N B0/35/49" E 73.50' 73.51' 1,220.00 05/327/06" N B0/35/49" E 198.85' 199.03' 100.00 95'33'54" S 44'2227" E 148.12' 166.79' VICINITY MAP MESA 98.85' 199.03' NO.00 95'33'54" S 44'2227" E 148.12' 166.79' VICINITY MAP MESA 98.85' 199.03' 100.00' CONTINE MAP VICINITY MAP<							
1,220.00° 3'27'08" N 84'03'20" E 73.50' 73.51' 2,068.00' 05'05'1" N 85'05'05" E 198.95' 199.92' 100.00' 95'33'54" S 44'22'7" E 148.12' 166.79' INE TABLE							
2,068.00' 05'30'51" N 8505'05" E 198.95' 199.03' 100.00' 95'33'54" S 44'22'27" E 148.12' 166.79' INDOO' WCINITY MAP ILINE TABLE		and the second design of the					
100.00' 95'33'54" \$ 44'22'27" E 148.12' 166.79' VCINITY MAP UNITY MAP MACCEC (172,346 SUMAP <td <="" colspan="2" td=""><td></td><td></td><td></td><td></td><td></td></td>	<td></td> <td></td> <td></td> <td></td> <td></td>						
Image: Second Secon							
CRAND MESA MESA MESA MESA MESA MESA MESA MESA	100.00 93.3		<u> </u>	, 10.12			
CRAND MESA MESA MESA MESA MESA MESA MESA MESA			[
AREA WESA WESA Image: State of the second seco							
Image: Content of the second seco	GRAND	AR AR					
 BOLLARD CALCULATED POINT ELECTRIC BOX ELECTRIC CONTERNATION ROD PED COLLATES, H, TEXAS" ELECTRIC TRANSFORMER ELECTRIC TRANSFORMER FIBER OPTIC HANDHOLE ELECTRIC TRANSFORMER SANTARY SEWER CLEAN OUT SANTARY SEWER CLEAN OUT SANTARY SEWER CLEAN OUT SANTARY SEWER CLEAN OUT STORM DRAIN MANHOLE TELEPHONE PEDESTAL WATER METER 	MESA			5 UZ Z7 35 E	112.39		
 BOLLARD CALCULATED POINT ELECTRIC BOX ELECTRIC CONTERNATION ROD PED COLLATES, H, TEXAS" ELECTRIC TRANSFORMER ELECTRIC TRANSFORMER FIBER OPTIC HANDHOLE ELECTRIC TRANSFORMER SANTARY SEWER CLEAN OUT SANTARY SEWER CLEAN OUT SANTARY SEWER CLEAN OUT SANTARY SEWER CLEAN OUT STORM DRAIN MANHOLE TELEPHONE PEDESTAL WATER METER 							
ACACULATED POINT CALCULATED POINT CELECTRIC BOX CELECTRIC MATER ELECTRIC TRANSFORMER ELECTRIC AND THE SANTARY SEWER CLEAN OUT STERM BELL MATER ALTA/NSPS LAND TITLE SURVEY OF A ACRE (172,346 SQUARE FEET) TRACT OF LAND ENDINON AND BEINC ALL OF LOT 50, BLOCK NO. 53, PARK GLEN ADDITION AND BEINC ALL OF LOT 50, BLOCK NO. 53, PARK GLEN ADDITION AND BEINC ALL OF LOT 50, BLOCK NO. 53, PARK GLEN ADDITION AND BEINC ALL OF LOT 50, BLOCK NO. 53, PARK GLEN ADDITION AND BEINC ALL OF LOT 50, BLOCK NO. 53, PARK GLEN ADDITION AND BEINC ALL OF LOT 50, BLOCK NO. 53, PARK GLEN ADDITION AND LOOS FOUNDATION, LONGHORN COUNTY, TEXAS AND ALSO BEINC TON OF A CALLED 0.994 ACRE TRACT OF LAND BESCRIBED AS TO BOY SCOUT FOUNDATION, LONGHORN COUNCIL, BOY SCOUTS OF AMERICA A TEXAS NON-PROPIT CORPORATION AS RECORDED IN INSTRUMENT NO, D209330053 AND CORRECTED IN INSTRUME	VIII	- +/		LEGEND			
ACACULATED POINT CALCULATED POINT CELECTRIC BOX CELECTRIC MATER ELECTRIC TRANSFORMER ELECTRIC AND THE SANTARY SEWER CLEAN OUT STERM BELL MATER ALTA/NSPS LAND TITLE SURVEY OF A ACRE (172,346 SQUARE FEET) TRACT OF LAND ENDINON AND BEINC ALL OF LOT 50, BLOCK NO. 53, PARK GLEN ADDITION AND BEINC ALL OF LOT 50, BLOCK NO. 53, PARK GLEN ADDITION AND BEINC ALL OF LOT 50, BLOCK NO. 53, PARK GLEN ADDITION AND BEINC ALL OF LOT 50, BLOCK NO. 53, PARK GLEN ADDITION AND BEINC ALL OF LOT 50, BLOCK NO. 53, PARK GLEN ADDITION AND BEINC ALL OF LOT 50, BLOCK NO. 53, PARK GLEN ADDITION AND LOOS FOUNDATION, LONGHORN COUNTY, TEXAS AND ALSO BEINC TON OF A CALLED 0.994 ACRE TRACT OF LAND BESCRIBED AS TO BOY SCOUT FOUNDATION, LONGHORN COUNCIL, BOY SCOUTS OF AMERICA A TEXAS NON-PROPIT CORPORATION AS RECORDED IN INSTRUMENT NO, D209330053 AND CORRECTED IN INSTRUME		\prec \parallel	(B) B(
ROD PDD ASSOCIATES, H, TEXAS" H, TEXAS" E ELECTRIC COUTLET E ELECTRIC TRANSFORMER Image: State of the state o	~ LL	\neg $ $ $ $					
ROD PED ASSOCIATES, H, TEXAS" H, TEXAS" B ELECTRIC OUTLET B ELECTRIC OUTLET B ELECTRIC OUTLET B ELECTRIC MATHOLE C ELECTRIC MANDHOLE C ELECTRIC M	ARK ALA	1377					
ROD PED AASSOCIATES, H, TEXAS" WISCELLANEOUS FEATURE SANTAPY SEWER CLEAN OUT SANTAPY SEWER CLEAN OUT SANTAPY SEWER CLEAN OUT SKIMMER LID SANTAPY SEWER CLEAN OUT SKIMMER LID STORM DRAIN MANHOLE TELEPHONE PEDESTAL WISTER WETE MATER METER ALTA/NSPS LAND TITLE SURVEY OF A ALTA/NSPS LAND TITLE SURVEY OF A ACCE (172,346 SQUARE FEET) TRACT OF LAND DUPMENT STERN BELL WATER WILLIAM BYANS SURVEY, ABSTRACT NO. 467 AND BRINC ALT OF LOT 50, BLOCK NO.59, PARK GLEN ADDITION ADDITION TO THE CITY OF FORT WORTH, TARRANT COUNTY, TEXAS AS RECORDED IN CABINET A, SLIDE 651 OF THE PLAT RECORDS OF TARRANT COUNTY, TEXAS AND BRINC AND BRINC OF A CALLED 0.994 ACRE TRACT OF LAND DESCRIBED AS TO OF A CALLED 0.994 ACRE TRACT OF LAND DESCRIBED AS TO OF A CALLED 0.994 ACRE TRACT OF LAND DESCRIBED AS SURVEYOR: RCONDONA & ASSOCIATES, INCC. SURVEYOR:	d N		E El	ECTRIC BOX			
ROD PED ASSOCIATES, H, TEXAS" H, TEXAS" H, TEXAS" LIGHT POLE H, TEXAS" H, TEXAS" H, TEXAS" H, TEXAS" H, TEXAS H,	ITT		EN EL	ECTRIC METER	: []		
ROD PED ASSOCIATES, H, TEXAS" H, TEXAS" H, TEXAS" LIGHT POLE H, TEXAS" H, TEXAS" H, TEXAS" H, TEXAS" H, TEXAS H,					т I I		
HOD ASSOCIATES, H, TEXAS" FIBER OPTIC HANDHOLE CLIGHT POLE Y LIGHT POLE SAUTARY SEWER CLEAN OUT B SAUTARY SEWER CLEAN OUT B SAUTARY SEWER CLEAN OUT B SPRINKLER VALVE B SPRINKLER VALVE STORM DRAIN MANHOLE C TELEPHONE MANHOLE TELEPHONE PEDESTAL W WATER METER WATER METER ACRE (172,346 SQUARE FEET) TRACT OF LAND VAGE 558 ACRE (172,346 SQUARE FEET) TRACT OF LAND CONTROL NOT THE WILLIAM EVANS SURVEY, ABSTRACT NO. 467 AND BEINC AND BEINC AND BEINC AND BEINC SO, BLOCK NO. 53, PARK GLEN ADDITION ADDITION TO THE CITY OF FORT WORTH, TARAAT COUNTY, TEXAS AND ALSO BEINC OF THE PLAT RECORDS OF TARANT COUNTY, TEXAS AND ALSO BEINC TON OF A CALLED 0.994 ACRE TRACT OF LAND DESCRIBED AS TO BOY SCOUT FOUNDATION, LONGHORN COUNCIL, BOY SCOUTS OF AMERICA A TEXAS NON-PROPIT CORPORATION AS RECORDED IN INSTRUMENT NO. D209330053 AND CORRECTED IN I	1	#1					
ASSOCIATES, H, TEXAS" ASSOCIATES, H, TEXAS" FIBER OPTIC HANDHOLE ASSOCIATES, H, TEXAS" FIBER OPTIC HANDHOLE SANTAPY SEWER CLEAN OUT SANTAPY SEWER CLEAN OUT STELEPHONE MANHOLE TELEPHONE MANHOLE TELEPHONE PEDESTAL W WATER METER ALTA/NSPS LAND TITLE SURVEY OF A ACRE (172,346 SQUARE FEET) TRACT OF LAND STERN BELL MEANY ACRE 558 ALTA/NSPS LAND TITLE SURVEY OF A ACRE (172,346 SQUARE FEET) TRACT OF LAND STERN BELL MEANY AND BENC ALL OF LOT 50, BLOCK NO. 53, PARK GLEN ADDITION ADDITION TO THE VILLIAM EVANS SURVEY, ABSTRACT NO. 467 AND MISS OF TARANT COUNTY, TEXAS AS RECORDED IN CABINET A, SLIDE 651 OF THE PLAT RECORDS OF TARANT COUNTY, TEXAS AS RECORDED IN CABINET A, SLIDE 651 OF THE PLAT RECORDS OF TARANT COUNTY, TEXAS AND ALSS DEFINC TON OF A CALLED 0.994 ACRE TRACT OF LAND DESCRIBED AS TO BOY SCOUT FOUNDATION, LONGHORN COUNCIL, BOY SCOUTS OF AMERICA A TEXAS NON-PROFIT CORPORATION AS RECORDED IN INSTRUMENT NO. D2030053 AND CORRECTED IN INSTRUMENT NO. D2030053 AND CONTON OT A CALLED O	ROD						
H, TEXAS" H, TEXAS H, TEXAS	PED			BER OPTIC HA	NDHOLE		
H, IEAAS H, IE	ASSOCIATES,		☆ u	GHT POLE			
SANITARY SEWER CLEAN OUT SKIMMER LID SFRINKLER VALVE STORM DRAIN MANHOLE TELEPHONE MANHOLE TELEPHONE PEDESTAL WATER METER WATER METER WATER METER MATER METER MATER METER STORM DRAIN MANHOLE TELEPHONE PEDESTAL WATER METER MATER METER MADITION ADDITION TO THE CITY OF FORT WORTH, TARANT COUNTY, TEXAS AS RECORDED IN CABINET A, SLIDE 661 OF THE PLAT RECORDS OF TARANT COUNTY, TEXAS AND ALSO BEING MA	n, IEXAS			ISCELLANEOUS	FEATURE		
 B SKIMMER LD B SKIMMER LD B SPRINKLER VALVE STORM DRAIN MANHOLE TELEPHONE MANHOLE TELEPHONE PEDESTAL W WATER METER ACRE (172,346 SQUARE FEET) TRACT OF LAND OF A ACREE (172,346 SQUARE FEET) TRACT OF LAND THE WILLIAM EVANS SURVEY, ABSTRACT NO. 467 AND BENC ALL OF LOT 50, BLOCK NO. 53, PARK GLEN ADDITION ADDITION TO THE VILLIAM EVANS SURVEY, ABSTRACT NO. 467 AND BENC ALL OF LOT 50, BLOCK NO. 53, PARK GLEN ADDITION ADDITION TO THE CITY OF FORT WORTH, TARRANT COUNTY, TEXAS AND ALSO BEINC TON OF A CALLED 0.994 ACRE TRACT OF LAND DESCRIBED AS TO NO F A CALLED 0.994 ACRE TRACT OF LAND DESCRIBED AS TO BOY SCOUT FOUNDATION, DATORED TRACT OF LAND DESCRIBED AS TO BOY SCOUT FOUNDATION, DATORED TRACT OF LAND DESCRIBED AS TO BOY SCOUT FOUNDATION, DATORED TRACT OF LAND DESCRIBED AS TO BOY SCOUT FOUNDATION, DATOR DATOR TON AS RECORDED IN INSTRUMENT NO. D209330053 AND CORRECTED IN INSTRUMENT NO. D20930055 AND AS RECORDED IN INSTRUMENT NO. D20930055 AND CORRECTED OFFICIAL PUBLIC RECORDS OF TARRANT COUNTY, TEXAS DETAIL PHOTOGRAPHY 7524 JACK NEWELL BLVD. SOUTH FORT WORTH, TEXAS 76118 PH 817.496.1424 FAX 817.496.1768 DATE: FEBRUARY 13, 2020 DRAWN BY: MMH					1		
 B SPRINKLER VALVE STORM DRAIN MANHOLE TELEPHONE MANHOLE TELEPHONE PEDESTAL WATER METER ACRE (172,346 SQUARE FEET) TRACT OF LAND TITLE SURVEY OF A ACRE (172,346 SQUARE FEET) TRACT OF LAND DENG ALL OF LOT 50, BLOCK NO. 53, PARK GLEN ADDITION ADDITION TO THE VILLIAM EVANS SURVEY, ABSTRACT NO. 467 AND BEING ALL OF LOT 50, BLOCK NO. 53, PARK GLEN ADDITION ADDITION TO THE CITY OF FORT WORTH, TARRANT COUNTY, TEXAS AND REING AND THE VILLIAM EVANS DELIMET A, SLIDE 651 OF THE PLAT RECORDS OF TARRANT COUNTY, TEXAS AND ALSO BEING AND ALSO BEING TON OF A CALLED 0.994 ACRE TRACT OF LAND DESCRIBED AS TO BOY SECULT FOUNDATION, LONGHORY COUNCLI, BOY SCOUTS OF ACRECTED IN INSTRUMENT NO. D209330053 AND CORRECTED IN INSTRUMENT NO. D20930055 OF THE OFFICIAL PUBLIC RECORDS OF TARRANT COUNTY, TEXAS SURVEYOR: RCONDONA & ASSOCIATES, INCC. ILAND SURVEYING AERIAL PHOTOGRAPHY 7524 JACK NEWELL BLVD. SOUTH FORT WORTH, TEXAS 76118 PH 817.496.1424 FAX 817.496.1768 BAB2001.00 DATE: FEBRUARY 13, 2020 DRAWN BY: MMH							
 STORM DRAIN MANHOLE STORM DRAIN MANHOLE TELEPHONE MANHOLE TELEPHONE PEDESTAL WATER METER ALTA/NSPS LAND TITLE SURVEY OF A ACRE (172,346 SQUARE FEET) TRACT OF LAND WATER METER ACRE (172,346 SQUARE FEET) TRACT OF LAND WING IN THE WILLIAM EVANS SURVEY, ABSTRACT NO. 467 AND BEING ALL OF LOT 50, BLOCK NO. 53, PARK CLEN ADDITION Addition to the city of fort worth, tarrant county, texas As RECORDED IN CABINET A, SLIDE 651 OF THE PLAT RECORDS OF TARRANT COUNTY, TEXAS AND ALSO BEING TON OF A CALLED 0.994 ACRE TRACT OF LAND DESCRIBED AS TO OF A MERICA A TEXAS NON-PROFIT CORPORATION AS RECORDED IN INSTRUMENT NO. D29300635 AND CORRECTED IN INSTRUMENT NO. D2100060345 OF THE OFFICIAL PUBLIC RECORDS OF TARRANT COUNTY, TEXAS SURVEYOR: RCONDONA & ASSOCIATES, INCC. IAND SURVEYING AERIAL PHOTOGRAPHY 7524 JACK NEWELL BLVD. SOUTH FORT WORTH, TEXAS 76118 PH 817.496.1424 FAX 817.496.1768 SABE2001.00 DATE: FEBRUARY 13, 2020 DRAWN BY: MMH	2						
 STORM DRAIN MANHOLE STORM DRAIN MANHOLE TELEPHONE MANHOLE TELEPHONE PEDESTAL WATER METER ALTA/NSPS LAND TITLE SURVEY OF A ACRE (172,346 SQUARE FEET) TRACT OF LAND WATER METER ACRE (172,346 SQUARE FEET) TRACT OF LAND WING IN THE WILLIAM EVANS SURVEY, ABSTRACT NO. 467 AND BEING ALL OF LOT 50, BLOCK NO. 53, PARK CLEN ADDITION Addition to the city of fort worth, tarrant county, texas As RECORDED IN CABINET A, SLIDE 651 OF THE PLAT RECORDS OF TARRANT COUNTY, TEXAS AND ALSO BEING TON OF A CALLED 0.994 ACRE TRACT OF LAND DESCRIBED AS TO OF A MERICA A TEXAS NON-PROFIT CORPORATION AS RECORDED IN INSTRUMENT NO. D29300635 AND CORRECTED IN INSTRUMENT NO. D2100060345 OF THE OFFICIAL PUBLIC RECORDS OF TARRANT COUNTY, TEXAS SURVEYOR: RCONDONA & ASSOCIATES, INCC. IAND SURVEYING AERIAL PHOTOGRAPHY 7524 JACK NEWELL BLVD. SOUTH FORT WORTH, TEXAS 76118 PH 817.496.1424 FAX 817.496.1768 SABE2001.00 DATE: FEBRUARY 13, 2020 DRAWN BY: MMH			🛛 😧 SI	PRINKLER VALV	Έ		
Image: Construct of the second se			🔊 ST	ORM DRAIN M	ANHOLE		
Image: Construct of the second se)		(T) TE	LEPHONE MAN	HOLE		
W WATER METER WATER METER WATER METER WATER METER WATER METER WATER NEEL WATER SURVEY AGE 558 ALTA/NSPS LAND TITLE SURVEY OF A ACRE (172,346 SQUARE FEET) TRACT OF LAND UNG IN THE WILLIAM BYANS SURVEY, ABSTRACT NO. 467 AND BEING ALL OF LOT 50, BLOCK NO. 53, PARK GLEN ADDITION ADDITION TO THE CITY OF FORT WORTH, TARANT COUNTY, TEXAS AS RECORDED IN CABINET A, SLIDE 661 OF THE PLAT RECORDS OF TARRANT COUNTY, TEXAS AND ALSO BEING TO BOY SCOUT FOUNDATION, LONGHORN COUNCIL, BOY SCOUTS OF AMERICA A TEXAS NON-PROFIT CORPORATION AS RECORDED IN INSTRUMENT NO. DZ90330053 AND CORRECTED IN STRUMENT NO. DZ90330053 AND CORRECTED IN INSTRUMENT NO. DZ90330053 DETEND ADDITION ADDITION DATION ADDITION ADDITION ADDITION ADD					11		
ACRE (172,346 SQUARE FEET) TRACT OF LAND MPANY AGE 558 ALTA/NSPS LAND TITLE SURVEY OF A ACRE (172,346 SQUARE FEET) TRACT OF LAND WING IN THE WILLIAM BYANS SURVEY, ABSTRACT NO. 467 AND BEING ALL OF LOT 50, BLOCK NO. 53, PARK GLEN ADDITION ADDITION TO THE CITY OF FORT WORTH, TARANT COUNTY, TEXAS AS RECORDED IN CABINET A, SLIDE 661 OF THE PLAT RECORDS OF TARRANT COUNTY, TEXAS AND ALSO BEING TON OF A CALLED 0.994 ACRE TRACT OF LAND DESCRIBED AS TO BOY SCOUT FOUNDATION, LONGHORN COUNCIL, BOY SCOUTS OF AMERICA A TEXAS NON-PROFIT CORPORATION AS RECORDED IN INSTRUMENT NO. D210060845 OF THE OFFICIAL PUBLIC RECORDS OF TARRANT COUNTY, TEXAS SURVEYOR: RCONDONA & ASSOCIATES, INC. LAND SURVEYING AERIAL PHOTOGRAPHY 7524 JACK NEWELL BLVD. SOUTH FORT WORTH, TEXAS 76118 PH 817.496.1424 FAX 817.496.1768 SAB2001.00 DATE: FEBRUARY 13, 2020 DRAWN BY: MMH					LSIAL		
D ESS" " E 0.24' CUIPMENT ESTERN BELL MPANY PAGE 558 ALTA/NSPS LAND TITLE SURVEY OF A ACRE (172,346 SQUARE FEET) TRACT OF LAND PING IN THE WILLIAM EVANS SURVEY, ABSTRACT NO. 467 AND BEINC ALL OF LOT 50, BLOCK NO. 53, PARK GLEN ADDITION ADDITION TO THE CITY OF FORT WORTH, TARRANT COUNTY, TEXAS AS RECORDED IN CABINET A, SLIDE 651 OF THE PLAT RECORDS OF TARRANT COUNTY, TEXAS AND ALSO BEINC TON OF A CALLED 0.994 ACRE TRACT OF LAND DESCRIBED AS TO BOY SCOUT FOUNDATION, LONGHORN COUNCIL, BOY SCOUTS OF AMERICA A TEXAS NON-PROFIT CORPORATION AS RECORDED IN INSTRUMENT NO. D2030053 AND CORRECTED IN INSTRUMENT NO. D2100060345 OF THE OFFICIAL PUBLIC RECORDS OF TARRANT COUNTY, TEXAS SURVEYOR: RCONDONA & ASSOCIATES, INC. LAND SURVEYING AERIAL PHOTOGRAPHY 7524 JACK NEWELL BLVD. SOUTH FORT WORTH, TEXAS 76118 PH 817.496.1424 FAX 817.496.1768 SAB2001.00 DATE: FEBRUARY 13, 2020 DRAWN BY: MMH			WM W.	AIER METER			
OF A ACRE (172,346 SQUARE FEET) TRACT OF LAND FING IN THE WILLIAM EVANS SURVEY, ABSTRACT NO. 467 AND BEING ALL OF LOT 50, BLOCK NO. 53, PARK GLEN ADDITION ADDITION TO THE CITY OF FORT WORTH, TARRANT COUNTY, TEXAS AS RECORDED IN CABINET A, SLIDE 651 OF THE PLAT RECORDS OF TARRANT COUNTY, TEXAS AND ALSO BEING TON OF A CALLED 0.994 ACRE TRACT OF LAND DESCRIBED AS TO BOY SCOUT FOUNDATION, LONGHORN COUNCIL, BOY SCOUTS OF AMERICA A TEXAS NON-PROFIT CORPORATION AS RECORDED IN INSTRUMENT NO. D209030053 AND CORRECTED IN INSTRUMENT NO. D2100060345 OF THE OFFICIAL PUBLIC RECORDS OF TARRANT COUNTY, TEXAS SURVEYOR: RCONDONA & ASSOCIATES, INC. LAND SURVEYING AERIAL PHOTOGRAPHY 7524 JACK NEWELL BLVD. SOUTH FORT WORTH, TEXAS 76118 PH 817.496.1424 FAX 817.496.1768 SABE2001.00 DATE: FEBRUARY 13, 2020 DRAWN BY: MMH	QUIPMENT ESTERN BELL MPANY 2AGE 558						
OF A ACRE (172,346 SQUARE FEET) TRACT OF LAND FING IN THE WILLIAM EVANS SURVEY, ABSTRACT NO. 467 AND BEING ALL OF LOT 50, BLOCK NO. 53, PARK GLEN ADDITION ADDITION TO THE CITY OF FORT WORTH, TARRANT COUNTY, TEXAS AS RECORDED IN CABINET A, SLIDE 651 OF THE PLAT RECORDS OF TARRANT COUNTY, TEXAS AND ALSO BEING TON OF A CALLED 0.994 ACRE TRACT OF LAND DESCRIBED AS TO BOY SCOUT FOUNDATION, LONGHORN COUNCIL, BOY SCOUTS OF AMERICA A TEXAS NON-PROFIT CORPORATION AS RECORDED IN INSTRUMENT NO. D209030053 AND CORRECTED IN INSTRUMENT NO. D2100060345 OF THE OFFICIAL PUBLIC RECORDS OF TARRANT COUNTY, TEXAS SURVEYOR: RCONDONA & ASSOCIATES, INC. LAND SURVEYING AERIAL PHOTOGRAPHY 7524 JACK NEWELL BLVD. SOUTH FORT WORTH, TEXAS 76118 PH 817.496.1424 FAX 817.496.1768 SABE2001.00 DATE: FEBRUARY 13, 2020 DRAWN BY: MMH		NODO LAND		TIDUEN			
ADDITION TO THE CITY OF FORT WORTH, TARRANT COUNTY, TEXAS AS RECORDED IN CABINET A, SLIDE 651 OF THE PLAT RECORDS OF TARRANT COUNTY, TEXAS AND ALSO BEINC TON OF A CALLED 0.994 ACRE TRACT OF LAND DESCRIBED AS TO BOY SCOUT FOUNDATION, LONGHORN COUNCIL, BOY SCOUTS OF AMERICA A TEXAS NON-PROFIT CORPORATION AS RECORDED IN INSTRUMENT NO. D209330053 AND CORRECTED IN INSTRUMENT NO. D2100060345 OF THE OFFICIAL PUBLIC RECORDS OF TARRANT COUNTY, TEXAS SURVEYOR: RONDONA & ASSOCIATES, INC. LAND SURVEYING AERIAL PHOTOGRAPHY 7524 JACK NEWELL BLVD. SOUTH FORT WORTH, TEXAS 76118 PH 817.496.1424 FAX 817.496.1768 SAIB2001.00 DATE: FEBRUARY 13, 2020 DRAWN BY: MMH	ACRE (172 Sing in the m	of a 346 SQUARI VILLIAM EVANS S AND BEIN	E FEET Urvey, A	") TRACI Ibstract n	io. 467		
AS RECORDED IN CABINET A, SLIDE 651 OF THE PLAT RECORDS OF TARRANT COUNTY, TEXAS AND ALSO BEING TON OF A CALLED 0.994 ACRE TRACT OF LAND DESCRIBED AS TO BOY SCOUT FOUNDATION, LONGHORN COUNCIL, BOY SCOUTS OF AMERICA A TEXAS NON-PROFIT CORPORATION AS RECORDED IN INSTRUMENT NO. D209330053 AND CORRECTED IN INSTRUMENT NO. D2100060345 OF THE OFFICIAL PUBLIC RECORDS OF TARRANT COUNTY, TEXAS SURVEYOR: RCONDONA & ASSOCIATES, INC. LAND SURVEYING AERIAL PHOTOGRAPHY 7524 JACK NEWELL BLVD. SOUTH FORT WORTH, TEXAS 76118 PH 817.496.1424 FAX 817.496.1768 SAIB2001.00 DATE: FEBRUARY 13, 2020 DRAWN BY: MMH		50, BLOCK NO. 5	3, PARK				
OF THE PLAT RECORDS OF TARRANT COUNTY, TEXAS AND ALSO BEINC TON OF A CALLED 0.994 ACRE TRACT OF LAND DESCRIBED AS TO BOY SCOUT FOUNDATION, LONGHORN COUNCIL, BOY SCOUTS OF AMERICA A TEXAS NON-PROFIT CORPORATION AS RECORDED IN INSTRUMENT NO. D209330053 AND CORRECTED IN INSTRUMENT NO. D2100060345 OF THE OFFICIAL PUBLIC RECORDS OF TARRANT COUNTY, TEXAS SURVEYOR: RONDONA & ASSOCIATES, INC. LAND SURVEYING AERIAL PHOTOGRAPHY 7524 JACK NEWELL BLVD. SOUTH FORT WORTH, TEXAS 76118 PH 817.496.1424 FAX 817.496.1768 GAIB2001.00 DATE: FEBRUARY 13, 2020 DRAWN BY: MMH					, TEXAS		
AND ALSO BEING TON OF A CALLED 0.994 ACRE TRACT OF LAND DESCRIBED AS TO BOY SCOUT FOUNDATION, LONGHORN COUNCIL, BOY SCOUTS OF AMERICA A TEXAS NON-PROFIT CORPORATION AS RECORDED IN INSTRUMENT NO. D209330053 AND CORRECTED IN INSTRUMENT NO. D2100060345 OF THE OFFICIAL PUBLIC RECORDS OF TARRANT COUNTY, TEXAS SURVEYOR: RRONDONA & ASSOCIATES, INC. LAND SURVEYING AERIAL PHOTOGRAPHY 7524 JACK NEWELL BLVD. SOUTH FORT WORTH, TEXAS 76118 PH 817.496.1424 FAX 817.496.1768 SAIB2001.00 DATE: FEBRUARY 13, 2020 DRAWN BY: MMH							
TO BOY SCOUT FOUNDATION, LONGHORN COUNCIL, BOY SCOUTS OF AMERICA A TEXAS NON-PROFIT CORPORATION AS RECORDED IN INSTRUMENT NO. D209330053 AND CORRECTED IN INSTRUMENT NO. D2100060345 OF THE OFFICIAL PUBLIC RECORDS OF TARRANT COUNTY, TEXAS SURVEYOR: CONDONA & ASSOCIATES, INC. LAND SURVEYING AERIAL PHOTOGRAPHY 7524 JACK NEWELL BLVD. SOUTH FORT WORTH, TEXAS 76118 PH 817.496.1424 FAX 817.496.1768		AND ALSO B	EING				
OF AMERICA A TEXAS NON-PROFIT CORPORATION AS RECORDED IN INSTRUMENT NO. D209330053 ADD CORRECTED IN INSTRUMENT NO. D2100060345 OF THE OFFICIAL PUBLIC RECORDS OF TARRANT COUNTY, TEXAS SURVEYOR: SURVEYOR: LAND SURVEYING AERIAL PHOTOGRAPHY 7524 JACK NEWELL BLVD. SOUTH FORT WORTH, TEXAS 76118 PH 817.496.1424 FAX 817.496.1768 GAIB2001.00 DATE: FEBRUARY 13, 2020 DRAWN BY: MMH		LED 0.994 ACRE	TRACT O				
AS RECORDED IN INSTRUMENT NO. D209330053 AND CORRECTED IN INSTRUMENT NO. D2100060345 OF THE OFFICIAL PUBLIC RECORDS OF TARRANT COUNTY, TEXAS SURVEYOR: RONDONA & ASSOCIATES, INC. LAND SURVEYING AERIAL PHOTOGRAPHY 7524 JACK NEWELL BLVD. SOUTH FORT WORTH, TEXAS 76118 PH 817.496.1424 FAX 817.496.1768 GAIB2001.00 DATE: FEBRUARY 13, 2020 DRAWN BY: MMH							
CORRECTED IN INSTRUMENT NO. D2100060345 OF THE OFFICIAL PUBLIC RECORDS OF TARRANT COUNTY, TEXAS SURVEYOR: RRONDONA & ASSOCIATES, INC. LAND SURVEYING AERIAL PHOTOGRAPHY 7524 JACK NEWELL BLVD. SOUTH FORT WORTH, TEXAS 76118 PH 817.496.1424 FAX 817.496.1768 SAIB2001.00 DATE: FEBRUARY 13, 2020 DRAWN BY: MMH					21		
OF THE OFFICIAL PUBLIC RECORDS OF TARRANT COUNTY, TEXAS SURVEYOR: ROONDONA & ASSOCIATES, INC. LAND SURVEYING AERIAL PHOTOGRAPHY 7524 JACK NEWELL BLVD. SOUTH FORT WORTH, TEXAS 76118 PH 817.496.1424 FAX 817.496.1768 GAIB2001.00	CORREC	TED IN INSTRUMEN	T NO. D21	00060345			
RRONDONA & ASSOCIATES, INC. LAND SURVEYING AERIAL PHOTOGRAPHY 7524 JACK NEWELL BLVD. SOUTH FORT WORTH, TEXAS 76118 PH 817.496.1424 FAX 817.496.1768 GAIB2001.00 DATE: FEBRUARY 13, 2020 DRAWN BY: MMH					TEXAS		
LAND SURVEYING AERIAL PHOTOGRAPHY 7524 JACK NEWELL BLVD. SOUTH FORT WORTH, TEXAS 76118 PH 817.496.1424 FAX 817.496.1768 GAIB2001.00 DATE: FEBRUARY 13, 2020 DRAWN BY: MMH	ng ang ang ang ang ang ang ang ang ang a	SURVEYO	R:		nen nya militakan katala katala da katala katala da katala katala katala katala katala katala katala katala kat		
AERIAL PHOTOGRAPHY 7524 JACK NEWELL BLVD. SOUTH FORT WORTH, TEXAS 76118 PH 817.496.1424 FAX 817.496.1768 GAIB2001.00 DATE: FEBRUARY 13, 2020 DRAWN BY: MMH	RROND	ONA & A	LSSO(CIATE	S, INC.		
AERIAL PHOTOGRAPHY 7524 JACK NEWELL BLVD. SOUTH FORT WORTH, TEXAS 76118 PH 817.496.1424 FAX 817.496.1768 GAIB2001.00 DATE: FEBRUARY 13, 2020 DRAWN BY: MMH		LAND SURV	EYING				
7524 JACK NEWELL BLVD. SOUTH FORT WORTH, TEXAS 76118 PH 817.496.1424GAIB2001.00DATE: FEBRUARY 13, 2020DRAWN BY: MMH				DUV			
FORT WORTH, TEXAS 76118 PH 817.496.1424 FAX 817.496.1768 GAIB2001.00 DATE: FEBRUARY 13, 2020 DRAWN BY: MMH	エ Λ 日				L		
PH 817.496.1424 FAX 817.496.1768 GAIB2001.00 DATE: FEBRUARY 13, 2020 DRAWN BY: MMH	X 1相				1		
GAIB2001.00 DATE: FEBRUARY 13, 2020 DRAWN BY: MMH					1768		
		FIL 017.490.1	TZH FA	A 017.490	. 1700		
			7 000-				
ARK VISIA_01P SCALE: 1" = 60' PAGE 1 OF 2	GAIB2001.00		13, 2020				
	ARK VISTA_01P	SCALE: $1'' = 60'$		PAGE 1 OF	2		

PROPERTY DESCRIPTION

Being a 3.957 acre tract of land situated in the William Evans Survey. Abstract No. 467, in the City of Fort Worth, Tarrant County, Texas, and being all of Lot 50, Block 53 of Phase V, Park Glen Addition, an addition to the City of Fort Worth, Tarrant County, Texas as recorded in Cabinet A, Slide 651 of the Plat Records of Tarrant County, Texas, said Lot 50 being described as Tract 1 in deed to Boy Scout Foundation. Longhorn Council, Boy Scouts of America, a Texas Non-Profit Corporation as recorded in Instrument No. D209330053 and corrected in Instrument No. D210006034 of the Official Public Records of Tarrant County. Texas, and being all of a called 0.994 acre tract of land described as Tract 2 in said deed to Boy Scout Foundation, Longhorn Council, Boy Scouts of America, a Texas Non-Profit Corporation, said 3.957 acre tract of land being more particularly described by metes and bounds as follows:

BEGINNING at a 5/8 inch iron rod with cap stamped "Carter & Burgess" found for the northwest corner of said Lot 50, said 5/8 inch iron rod with cap stamped "Carter & Burgess" being the northeast corner of Lot 2. Block 53 of Park Glen Addition Phase V, an addition to the City of Fort Worth, Tarrant County, Texas as recorded in Cabinet A. Slide 108 of said Plat Records of Tarrant County. Texas, said 5/8 inch iron rod with cap stamped "Carter & Burgess" being in the south right-of-way line of Basswood Boulevard (variable width right-of-way), said 5/8 inch iron rod with cap stamped "Carter & Burgess" also being the beginning of a non-tangent curve to the right having a radius of 2,080,00 feet, a central angle of 00 degrees 19 minutes 27 seconds, and whose chord bears North 75 degrees 14 minutes 59 seconds East, a chord length of 11 77 feet

THENCE with the north line of said Lot 50, with the south right-of-way line of said Basswood Boulevard. and with said non-tangent curve to the right. an arc length of 11.77 feet to a 5/8 inch iron rod with cap stamped "GORRONDONA & ASSOCIATES, INC. FORT WORTH, TEXAS" set for the beginning of a compound curve to the right having a radius of 980.00 feet a central angle of 10 degrees 22 minutes 12 seconds, and whose chord bears North 80 degrees 35 minutes 49 seconds East, a chord length of 177.13 feet:

THENCE with the north line of said Lot 50, with the south right-of-way line of said Basswood Boulevard, and with said compound curve to the right, an arc length of 177.37 feet to a 5/8 inch iron rod with cap stamped "Carter & Burgess" found for the beginning of a reverse curve to the left having a radius of 1,220.00 feet, a central angle of 03 degrees 27 minutes 08 seconds, and whose chord bears North 84 degrees 03 minutes 20 seconds East, a chord length of 73.50 feet;

THENCE with the north line of said Lot 50, with the south right-of-way line of said Basswood Boulevard, and with said reverse curve to the left, an arc length of 73.51 feet to a 5/8 inch iron rod with cap stamped "Carter & Burgess" found for the beginning of a reverse curve to the right having a radius of 2,068.00 feet, a central angle of 05 degrees 30 minutes 51 seconds, and whose chord bears North 85 degrees 05 minutes 05 seconds East, a chord length of 198.95 feet;

THENCE with the north line of said Lot 50, with the south right-of-way line of said Basswood Boulevard, and with said reverse curve to the right, an arc length of 199.03 feet to a 5/8 inch iron rod with cap stamped "GORRONDONA & ASSOCIATES, INC. FORT WORTH, TEXAS" set for the most northerly northeast corner of said Lot 50, said 5/8 inch iron rod with cap stamped "GORRONDONA & ASSOCIATES, INC. FORT WORTH, TEXAS" being the beginning of a compound curve to the right having a radius of 100.00 feet, a central angle of 95 degrees 33 minutes 54 seconds, and whose chord bears South 44 degrees 22 minutes 27 seconds East, a chord length of 148.12 feet

THENCE with the north line of said Lot 50, with the south right-of-way line of said Basswood Boulevard, and with said compound curve to the right, an arc length of 166.79 feet to a 5/8 inch iron rod with cap stamped "GORRONDONA & ASSOCIATES, INC. FORT WORTH, TEXAS" set for the most easterly northeast corner of said Lot 50, said 5/8 inch iron rod with cap stamped "GORRONDONA & ASSOCIATES, INC. FORT WORTH, TEXAS" being intersection of the south right-of-way line of said Basswood Boulevard with the west right-of-way line of Park Vista Boulevard (variable width right-of-way);

THENCE South 03 degrees 24 minutes 27 seconds West, with the east line of said Lot 50 and with the west right-of-way line of said Park Vista Boulevard, a distance of 171.69 feet to a calculated point for the southeast corner of said Lot 50, said calculated point being the northeast corner of said called 0.994 acre tract of land, from which a 5/8 inch iron rod with cap stamped "Carter & Burgess" found for reference bears South 33 degrees 46 minutes 41 seconds East, a distance of 0.24 feet;

THENCE South 02 degrees 27 minutes 35 seconds East, with the east line of said called 0.994 acre tract of land and with the west right-of-way line of said Park Vista Boulevard, a distance of 112.39 feet to a 5/8 inch iron rod with cap stamped "GORRONDONA & ASSOCIATES. INC. FORT WORTH. TEXAS" set for the southeast corner of said called 0.994 acre tract of land, said 5/8 inch iron rod with cap stamped "GORRONDONA & ASSOCIATES, INC. FORT WORTH, TEXAS" being the northeast corner of Lot 25, Block 53 of Park Glen Addition, an addition to the City of Fort Worth, Tarrant County, Texas as recorded in Cabinet A, Slide 3980 of said Plat Records of Tarrant County, Texas;

THENCE North 86 degrees 35 minutes 33 seconds West, with the south line of said called 0.994 acre tract of land and with the north line of said Lot 25, passing at a distance of 67,45 feet, a 5/8 inch iron rod with cap stamped "Carter & Burgess" found for the northwest corner of said Lot 25 and being the northeast corner of Lot 24, Block 53 of said Park Glen Addition, passing at a distance of 127.46 feet, a 5/8 inch iron rod with cap stamped "Carter & Burgess" found for the northwest corner of said Lot 24 and being the northeast corner of Lot 23, Block 53 of said Park Glen Addition, in all, a distance of 199.86 feet to a calculated point for the northwest corner of said Lot 23, said calculated point being the northeast corner of Lot 22, Block 53 of said Park Glen Addition, said calculated point being an angle point in the south line of said called 0.994 acre tract of land, from which a 5/8 inch iron rod with cap stamped "Carter & Burgess" found for reference bears South 02 degrees 10 minutes 12 seconds East, a distance of 0.37 feet;

THENCE South 73 degrees 35 minutes 27 seconds West, with the south line of said called 0.994 acre tract of land and with the north line of said Lot 22, passing at a distance of 79.29 feet, a 5/8 inch iron rod found for the northwest corner of said Lot 22 and being the northeast corner of Lot 21, Block 53 of said Park Glen Addition, in all, a distance of 147.68 feet to a 5/8 inch iron rod with cap stamped "Carter & Burgess" found for the southwest corner of said called 0.994 acre tract of land, said 5/8 inch iron rod with cap stamped "Carter & Burgess" being the southeast corner of said Lot 2, said 5/8 inch iron rod with cap stamped "Carter & Burgess" also being an angle point in the north line of said Lot 21:

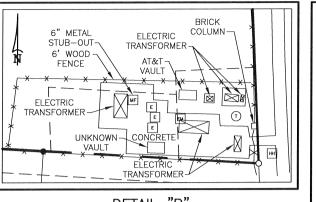
THENCE North 30 degrees 35 minutes 33 seconds West, with the westerly line of said called 0.994 acre tract of land and with the easterly line of said Lot 2, passing at a distance of 103.30 feet, a 5/8 inch iron rod with cap stamped "GORRONDONA & ASSOCIATES, INC. FORT WORTH, TEXAS" set for the northwest corner of said called 0.994 acre tract of land and being the southwest corner of said Lot 50, in all, a distance of 421.45 feet to the POINT OF BEGINNING and containing 172,346 square feet or 3.957 acres of land, more or less.

CERTIFICATION

To Boy Scout Foundation, Longhorn Council, Boy Scouts of America; Vijayabalan Babu and Chitra Babu; Rattikin Title Company; and Chicago Title Insurance Company:

This is to certify that this map or plat and the survey on which it is based were made in accordance with the 2016 Minimum Standard Detail Requirements for ALTA/NSPS Land Title Surveys, jointly established and adopted by ALTA and NSPS. The fieldwork was completed on February 13, 2020.

Date of Plat or Map: February 13, 2020.



DETAIL "B" NOT TO SCALE

TITLE COMMITMENT GF NO.: 20-0195 SCHEDULE "B" ITEMS:

10d. A 10 foot wide utility easement along the Northerly and Easterly side(s) of the property, as shown by plat recorded in Cabinet A, Slide 651, Deed Records of Tarrant County, Texas. (Affects Tract 1 and is shown on survey)

10e. A 5 foot wide utility easement along the Southerly side(s) of the property, as shown by plat recorded in Cabinet A, Slide 651, Deed Records of Tarrant County, Texas. (Affects Tract 1 and is shown on survey)

ħ

NOTES:

10f. Notice(s) of any law, ordinance, permit, fees or governmental regulation (including building and zoning) restricting, regulating, prohibiting or relating to the occupancy, use, or enjoyment of the property, as noted and/or shown on plat recorded in Cabinet A. Slide 651, Deed Records of Tarrant County, Texas. (Affects Tract 1)

10g. Interest in all oil, gas, and other minerals as shown in instrument recorded in Volume 7755, Page 1883, Deed Records of Tarrant County, Texas. Title to said mineral interest has not been checked subsequent to the date of recording of the referenced instrument. (Affects both Tracts)

10h. Interest in all oil, gas, and other minerals as shown in instrument recorded in Volume 9326, Page 49, Deed Records of Tarrant County, Texas. Title to said mineral interest has not been checked subsequent to the date of recording of the referenced instrument. (Affects Tract 2)

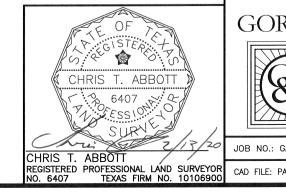
10i. Lien securing assessments and/or charges as set forth in document recorded in Volume 9565 Page 617 Deed Records of Tarrant County. Texas, as may be amended. (Affects both Tracts)

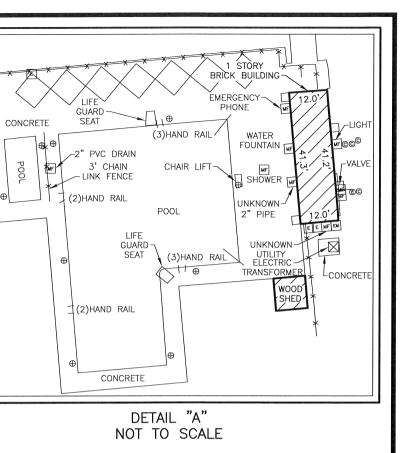
10j. Interest in all water, oil, gas, and other minerals as shown in instrument recorded in Volume 10180, Page 45, Deed Records of Tarrant County, Texas. Title to said mineral interest has not been checked subsequent to the date of recording of the referenced instrument. (Affects Tract 1)

10k. Easement for right-of-way granted to Texas Utilities Electric Company by instrument recorded in Volume 10267, Page 810, Deed Records of Tarrant County, Texas, (Affects Tract 1 and cannot be shown, No metes and bounds.)

10I. Easement for right-of-way granted to Southwestern Bell Telephone Company by instrument recorded in Volume 12800, Page 558, Deed Records of Tarrant County, Texas. (Affects Tract 2 and is shown on survev)

10m. Easement for right-of-way granted to Southwestern Bell Telephone Company by instrument recorded in Volume 14366, Page 427, Deed Records of Tarrant County, Texas. (Affects Tract 2 and is shown on survev)





All bearings are based on the Texas State Plane Coordinate System, N.A.D. 83, North Central Zone 4202. All distances and areas shown are surface values and may be converted to grid by dividing by 0.9998800143 conversion factor for Tarrant County of 1.00012

2. This survey was performed in conjunction with the title report issued by Chicago Title Insurance Company, GF No.: 20-0195 with an effective date of January 20, 2020.

3. The new property description describes the same real estate as the record description.

ALTA/NSPS LAND TITLE SURVEY OF A OF A 3.957 ACRE (172,346 SQUARE FEET) TRACT OF LAND BEING IN THE WILLIAM EVANS SURVEY, ABSTRACT NO. 467 AND BEING ALL OF LOT 50, BLOCK NO. 53, PARK GLEN ADDITION AN ADDITION TO THE CITY OF FORT WORTH, TARRANT COUNTY, TEXAS AS RECORDED IN CABINET A, SLIDE 651 OF THE PLAT RECORDS OF TARRANT COUNTY, TEXAS AND ALSO BEING A PORTION OF A CALLED 0.994 ACRE TRACT OF LAND DESCRIBED AS TRACT 2 TO BOY SCOUT FOUNDATION, LONGHORN COUNCIL, BOY SCOUTS OF AMERICA A TEXAS NON-PROFIT CORPORATION AS RECORDED IN INSTRUMENT NO. D209330053 AND CORRECTED IN INSTRUMENT NO. D2100060345 OF THE OFFICIAL PUBLIC RECORDS OF TARRANT COUNTY, TEXAS				
	SURVEYOR:			
GORRONDONA & ASSOCIATES, INC.				
LAND SURVEYING AERIAL PHOTOGRAPHY 7524 JACK NEWELL BLVD. SOUTH FORT WORTH, TEXAS 76118 PH 817.496.1424 FAX 817.496.1768				
JOB NO.: GAIB2001.00	DATE: FEBRUARY 13, 2020 DRAWN BY: MMH			
CAD FILE: PARK VISTA_01P	K VISTA_01P SCALE: 1" = 60' PAGE 2 OF 2			